

PREPARED FOR Spire	DRAWN BY:	NDK 12/16/2016			
	CHECKED BY:	KPW 12/19/2016			
STL Pipeline	ENG. APPROVAL:	DG 12/19/2016			
MOTT MACDONALD	APPROVED BY:	JW 12/19/2016			
	REV. DATE:	01/2017			
	REVISION:	1			
	DESC:	ISSUE FOR FERC			
	DWG. NO:	STLP-ASI-004			

Mississippi River

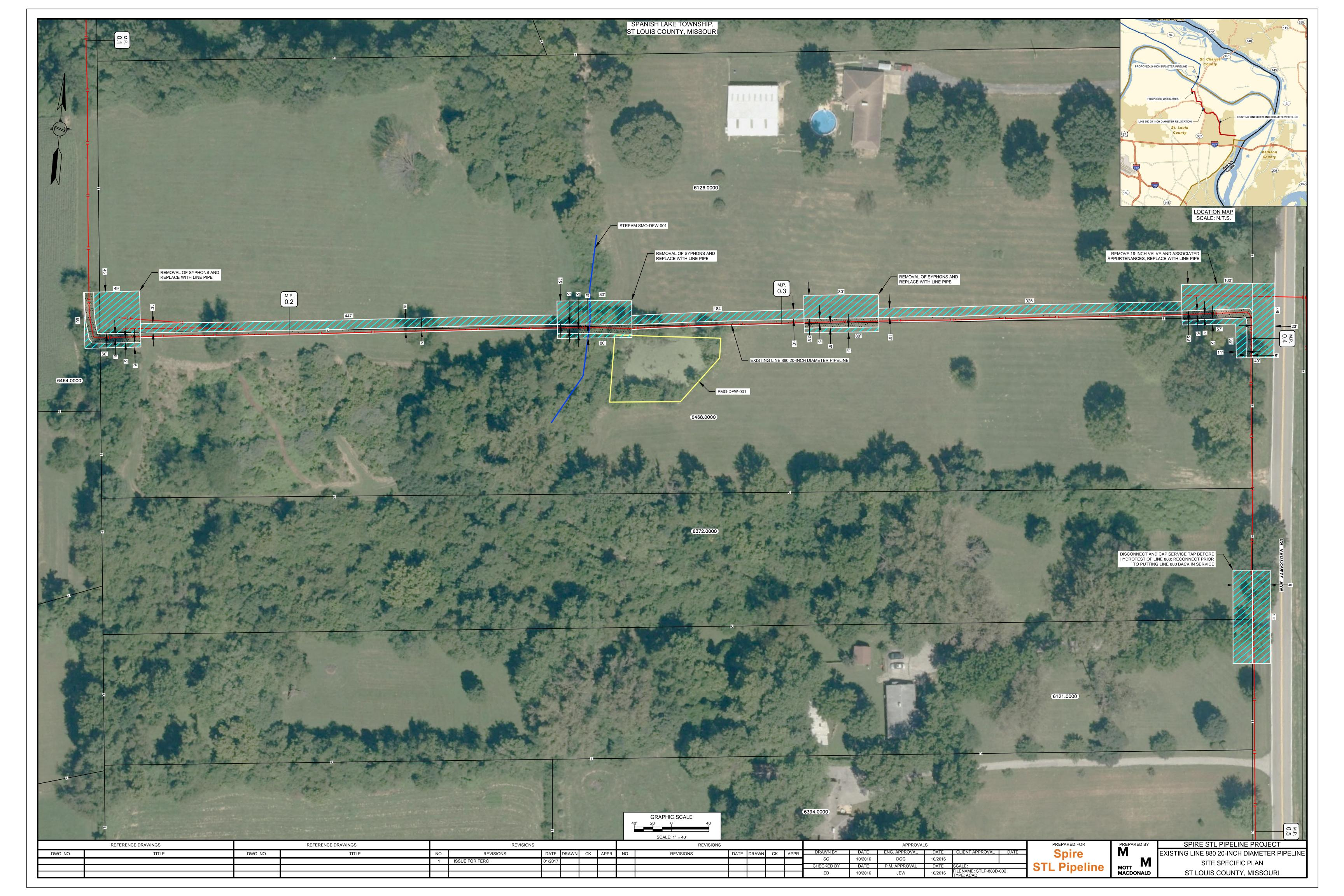
MISSOUR LINOIS

Island Chute



MADISON COUNTY

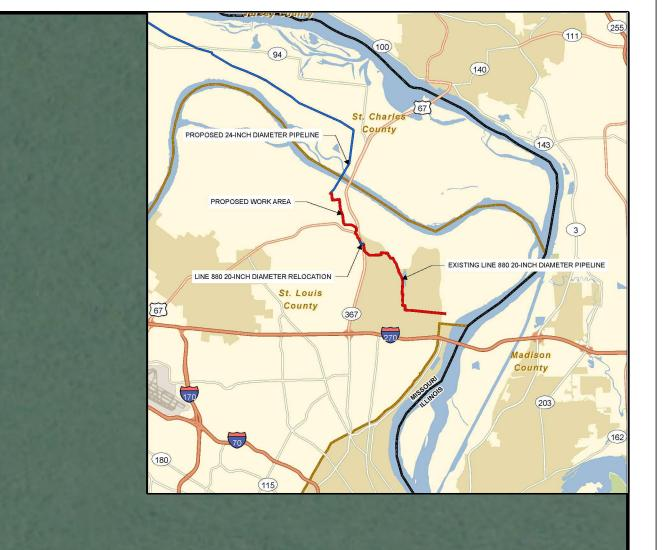


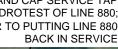















6094.0000


6091.0000

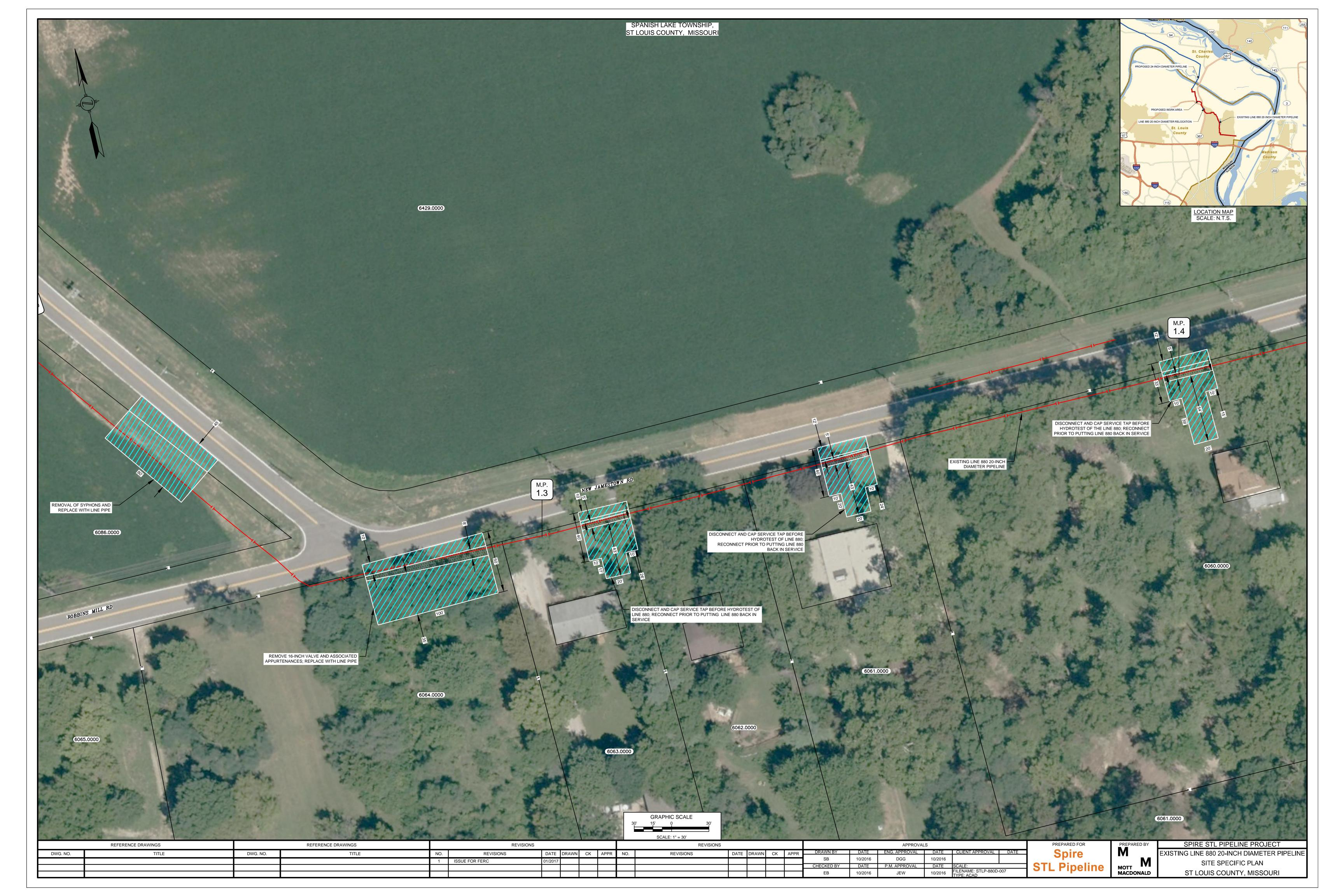
SPIRE STL PIPELINE PROJECT EXISTING LINE 880 20-INCH DIAMETER PIPELINE SITE SPECIFIC PLAN ST LOUIS COUNTY, MISSOURI







PREPARED FOR



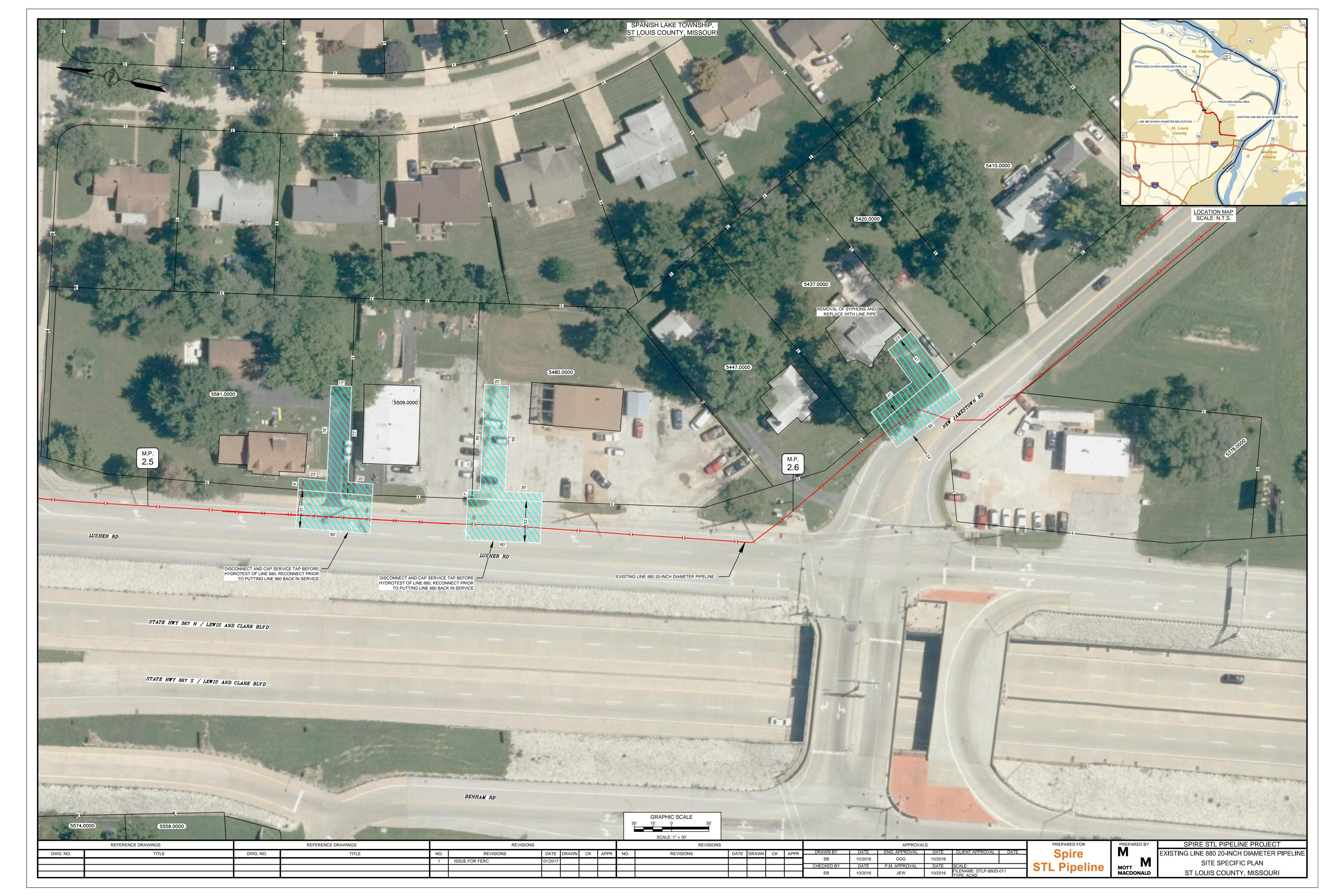


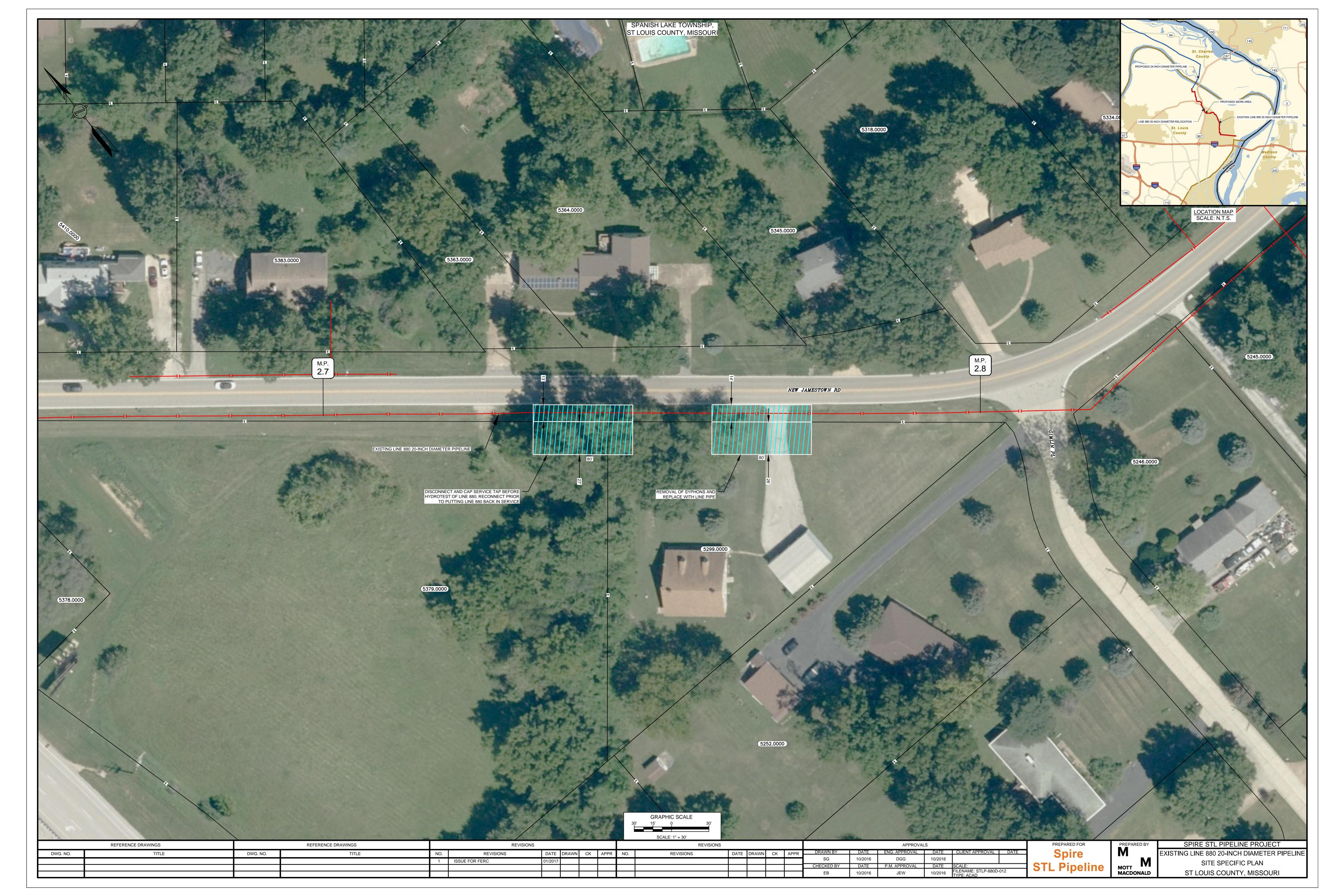




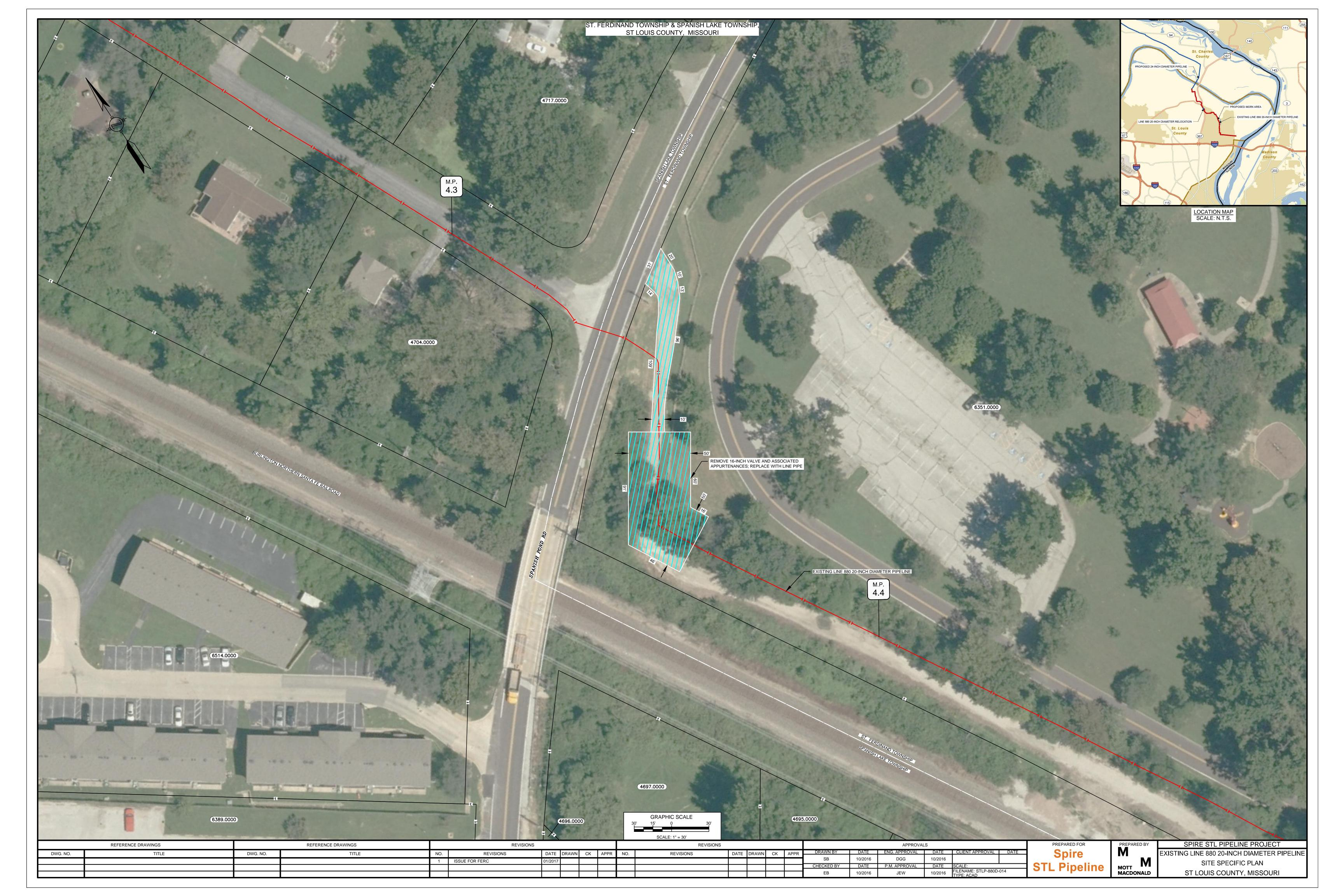


REVISIONS	DATE	DRAWN	CK	APPR	NO.	REVISIONS	DATE	DRAWN	CK	APPR	DRAWN BY	DATE	ENG. APPROVAL	₽
JE FOR FERC	01/2017		-		_				-		JC		DGG	
											CHECKED BY	DATE	P.M. APPROVAL	Γ
											EB		JEW	











REVISIONS						REVISIONS	APPROVALS							
REVISIONS	DATE	DRAWN	СК	APPR	NO.	REVISIONS	DATE	DRAWN	CK	APPR	DRAWN BY	DATE	ENG. APPROVAL	
			0				27.112	2.0.000	0.1		AK	10/2016	DGG	
E FOR FERC	01/2017													
											CHECKED BY	DATE	P.M. APPROVAL	
											EB	10/2016	JEW	

1

2521.0000

PENDING INFO FROM SURVEY

M.P.

6.2

